NOTE: This section contains the registration of the land comprised in this register unit.

### **Register** of COMMON LAND.

### LAND SECTION-Sheet No. 1

	-	
	×	
	No. and date of entry	Description of the land, reference to the register map, registration particulars, etc.
	l	The land containing 74.08 acres or thereabouts known as Brill Common in the Parish of B
	26 JUN 1968	Aylesbury, as marked with a green verge line inisde the boundary on sheets 106, 107, 108 and distinguished by the number of this register unit. Registered pursuant to application no. 2 the Brill Parish Council by their Clerk, Thomas Arthur Butler, of The Square, Brill. (Begis
	2	The registration at entry No. 1 above, which was disputed, became final on 28th August, 1978.
	1 4 DEC 1978	
	3	REGISTRATION AMENDMENT - The part of this land comprised in this register unit adjoining the northern bo to be Common Land on 19th March 1986 and is removed form the register pursuant to application made the 22
	11 MAY 1987	2, Crossroads, Brill.
	a maa	
	and a second second second	
1		

C.R. Form 2

Registration a	authority
----------------	-----------



BUCKINGHAMSHIRE COUNTY COUNCIL

Register unit No. CL.109 Edition No. 1

See Overleaf for Notes

Brill in the Rural District of l 109 of the register map and 208 made the 3rd May 1968, by stration provisional).


oundary of 2, Crossroads, Brill ceased 2nd November 1986 by Mr. R.W. Dodd of

.

.

A. Lempkousk!

No. and date of note	Notes	No. and date of note	Notes
1	The Trustees of the Ernest Cook Trust of Fairford Park, Fairford,		
3rd July, 1968	Gloucestershire, claim a right of way over Span Green to obtain access to 0.5.140 and 0.5.139 from either Touchbridge Farm or Boarstall Wood.		
1908			
2	Arthur Robert Wheeler of 9 Garden City, Thame,		
31 JAN 1969	Oxfordshire, claims a right of way from Span Green as part of Brill Common, being the land comprised in		
	this register unit, to the field in Brill Parish known as Crooks Hill formerly Cockshoot Hill.	-	
З	Arthur Robert Wheeler of 9 Garden City, Thame,		
31 JAN 1969	Oxfordshire, claims a right of way to Manor Cottages, Brill, from the public highway by means of an unadopted		
JI JMIN	road across Brill Common, being the land comprised in this register unit.		
4	Jimmy Bunce of Woodside, Brae Hill Close, Brill,		
20th Nov., 1969.	Aylesbury, claims a right of way for wagons and cattle, etc., down the Green Lane, being part of the land		
	comprised in this register unit, leading off the Brill- Oakley Road opposite Nashway Farmand meeting the Brill-Oakley Road again at Little London Green to a		
	field known as Saunder's Close no. 212 on the Ordnance Survey Map of 1881 for the Parish of Brill.		
5	Richard William Hawes of Fennemore Farm, Oakley, Aylesbury,	4. 	
31 JUL 1970	claims a right of way to cross the Span Green, being part of the land comprised in this register unit, to the fields of Fennemore Farm.		
	TOTWORDTO TOTWS		
6	Mrs. Margaret Daisy Evans of Little London Green Farm, I6, Little London Green, Oakley, Aylesbury, claims a right of		
3 1 JUL 1970	access from Little London Green Farm, comprising ordnance enclosures II8, I20, I2I, II9, 96, I02, 84 and 85 across the land		
	comprised in this register unit.		
7 21st Oct.,	The objection no. 59 of Ivor Sydney Healy of Spurt Street, Cuddington, Aylesbury, made the 24th September, 1970, is noted in		
1970	respect of registration entry no. I in this section.		
			, * ·



**COMMONS REGISTRATION ACT 1965** 

NOTE: This section contains the registration of every right of common registered under the Act as exercisable over the whole or any part of the land described in the land section of this register unit.

**Register of** 

COMMON LAND

### RIGHTS SECTION-Sheet No. 1

1 No. and date of entry	2 No. and date of application	3 Name and address of every applicant for registration, and the capacity in which he applied	4 Particulars of the right of common, and of the land over which it is exercisable	5 Particulars of the the right is attacl
1 3 1 JAN 1969	178 11thtAprp: 1968	Sydney Charles Williams, .Tramway Farm, Brill. (Tenant) Tenat nay M. Rochardsa	To graze no more than 12 beasts over the whole of the land comprised in this register unit. (Registration-provisional)	Tramway F containin on the su of this r
2 <b>3 1</b> JAN 1969	529 28th:June 1968	Henry George Aldington, Springfield Farm, Brill, Aylesbury. (Owner) V.D. Hall	A right of herbage for 30 cattle and 70 sheep over the whole of the land comprised in this register unit. (Registration provisional)	Springfie enclosure 327,and 3 supplemen registrat
3 31 JAN 1969	679 9th Jan. 1969	Kenvon James Pointer 23 Brachill Road, Brill. (Owner) Cransferred to Mrs. Patricia Anne of Hunters Ledge 9, The Green, Brill	The right to graze 100 animals (cattle, she horses and goats) and/or poultry, without any restriction on the period during which the right may be exercised, over the whole of the land comprised in this register unit. (Registration-provisional)	ep, The ri is a righ Parish.
4 <b>3 1 JAN</b> 1969	680 15th Jan. 1969	of Hunters Lodge 9, The Green, Bnu Walter Pointer, The Bakery, Windmill Street, Brill, and Edith Florence Pointer, his wife. (Owners)	The right to graze 100 animals (cattle, sheep, horses and goats) and/or poultry, wi without any restriction on the period during which the right may be exercised, over the whole of the land comprised in this register unit. (Registration provisional)	The right this a righ Parish.
5 31 JAN 1969	681 1tth Jan. 1969	Donato Thomas Pointer, 31 The Firs, Brill. (Owner) Transferred to Mr Alexander March Courses & Onr Edward March Caines of Conduit Hill Rise, Thank,	The right to graze 100 animals (cattle, sheep, horses and goats) and/or poultry, without any restriction on the period during which the right may be exercised, over the whole of the land comprised in this register unit. (Registration provisional)	The right a right f Parish.
		Oxfordshire, 0x.9 2EL		

C.R. Form 3

#### Registration authority

BUCKINGHAMSHIRE COUNTY COUNCIL

Register unit No. CL. 109 Edition No. 1

See Overleaf for Notes

### the land (if any) to which cached

Farm, Brill, ing about 11 acres, shown edged red supplemental map bearing the number registration.

ield Farm, Brill, comprising ordnance res nos. 295, 296, 317, 320, 321, 322, 333 shown coloured pink on the ental map bearing the number of this ation.

right is not attached to any land but ght for all the inhabitants of Brill

nt is not attached to any land but ght for all the inhabitants of Brill

nt is not attached to any land but is for all the inhabitants of Brill

, i		i	
No. and date of note	Notes	No. and date of note	Notes
1 21 OCT 1970	Every objection to the registration, whether as common lar land or as a town or village green, of any land comprised in this register unit has effect as an objection to any registration (whenever made) under section 4 of the Commons Registration Act, 1965, of any rights over that land, whether that registration appears in this register or in the Register of Town or Village Greens. If any of the land is also registered as town or village green, a note to that effect will appear in each section of this register unit.	d or .	
2 1 1 NOV 1975	The application of Margaret Daisy Evans of 16 Little London Green, Oakley, Brill, No. 884 made the 2nd January, 1970, is noted in respect of the registration at entry no. 10.		
3 1 1 NOV 1975	The application of Ronald Herbert John Wyatt and Ronald Alexander Wyatt, trading as Messrs. R. Wyatt & Son, of Hillside Farm, Oakley Road, Brill, No. 886 made the 2nd January, 1970, is noted in respect of the registrations at entry nos. 11 and 12.		
4 1 1 NOV 1975	The application of Dennis Stanley Pointer, of 2 Park Rise, Ambrosden, Oxon. No. 887 made the 2nd January, 1970, is noted in respect of the registration at entry no. 13.		
5 1 1 NOV 1975	The application of Leonard William Bruce Hawes of Willow Close Farm, Bicester Road, Oakley, Aylesbury, No. 888 made the 2nd January, 1970, is noted in respect of the registration at entry no. 9.		



NOTE: This section contains the registration of every right of common registered under the Act as exercisable over the whole or any part of the land described in the land section of this register unit.


# Register of COMMON LAND

### RIGHTS SECTION-Sheet No. 2

and the second s				Character and the second se
1 No. and date of entry	2 No. and date of application	3 Name and address of every applicant for registration, and the capacity in which he applied	4 Particulars of the right of common, and of the land over which it is exercisable	5 Particulars of the right is att
6	682	Francis Arthur Pointer,	The right to graze up to 100 animals (cattle, sheep	The right
31 JAN 1969	15th Jan. 1969	The Bakery, 50 Windmill Street,	horses and goats) and/or poultry, without any restriction on the period during which the right	for all t
		Brill. Owner.	may be exercised, over the whole of the land comprised in this register unit. (Registration provisional).	
			(100 TD OTO TOT - PT OF HOROTOT) .	
7	742	Ronald Thomas Pointer,	To graze 100 animals (cattle, sheep,	The righ
20th Nov., 1969.	4th Sept. 1969	BRILL, Bucks.	horses and goats) and/or poultry, without any restriction on the period during which	is a rig Parish.
		Owner.	the right may be exercised, over the whole of the land comprised in this register unit.	
			(Registration provisional).	
8	759	John William Hartwell The Pheasant,	To graze 80 sheep over the whole of the land comprised in this register unit.	The land
- 1 DEC 1969	21st Nov 1969	Brill, Aylesbury. Tenant.	(Registration provisional).	registra
9	660			
7	883 2nd. Jan.,	Mrs. Edna Dover, Willow Close Farm,	To graze 2 ponies 25 sheep and I2 cattle, over Span	The enclo
3 I JUL 1910	1970	Bicester Road, Oakley,	Green, with Pikkle Lane and Nashways Lane, being the part of the land comprised in this register unit lying west of the lines lettered respectively	sheets nu lanes, as number of
		Aylesbury. Owner.	A-B-C- and D-E on the register map. (-Registration - Provisional)	number or
I0	883 2nd. Jan.,	Mrs. Edna Dover, Willow Close Farm,	To graze I pony, 20 cattle and 40 sheep, over Span Green, with Pikkle Lane and Nashways Lane,	The enclo Ordnance
3 1 JUL 1970	1970	Bicester Road, Oakley,	being the part of the land comprised in this register unit lying west of the lines lettered	adjoining bearing t
		Aylesbury. Owner.	respectively A-B-C and D-E on the register map. ( Registration-provisional )	
	883	Mrs Edna Dover,	To graze IO cattle, over Span Green, with Pikkle	The enclo

C.R. Form 3

	No. and date of note	Notes	No. and date of note	Notes
3				
1				



NOTE: This section contains the registration of every right of common registered under the Act as BUCKINGHAMSHIRE COUNTY COUNCIL exercisable over the whole or any part of the land described in the land section of this register unit.

# Register of COMMON LAND

### RIGHTS SECTION-Sheet No. 3

1 No. and date of entry	2 No. and date of application	3 Name and address of every applicant for registration, and the capacity in which he applied	4 Particulars of the right of common, and of the land over which it is exercisable	5 Particulars of t the right is atta
I2 3 1 JUL 1970	883 2nd. Jan 1970	Mrs. Edna Dover, Willow Close Farm, Bicester Road, Oakley, Aylesbury Tenant.	To graze IO cattle over Span Green, with Pikkle Lane and Nashways Lane, being the part of the land comprised in this register unit lying west of the lines lettered respectively A-B-C- and D-E on the register map. ( Registration provisional )	The enclose sheets num lanes, as number of
I3 3 1 JUL 19 <b>70</b>	883 2nd. Jan., 1970	Mrs. Edna Dover, Willow Close Farm, Bicester Road, Oakley, Aylesbury. Owner.	To graze IO cattle and 50 sheep, over Span Green, with Pikkle Lane and Nashways Lane, being the part of the land comprised in this register unit lying west of the lines lettered respectively A-B-C and D-E on the register map. (Registration provisional)	The enclos sheets num as shown o this regis
3 1 JUL 1970	884 2nd Jan., 1970	Mrs. Margaret Daisy Evans, I6, Little London Green, Cakley, Brill. Tenant.	To graze I pony, 20 cattle and 40 sheep, over Span Green, with Pikkle Lane and Nashways Lane, being to the part of the land comprised in this register unit lying west of the lines lettered respectively A-B-C and D-E on the register map. (Registration provisional) see entry No. 20	adjoining
<del>15</del> 3 1 JUL 1970	886 2nd. Jan., 1970	Ronald Herbert John Wyatt and Ronald Alexander trading as Messrs. R. Wyatt and Son, Hillside Farm, Oakley Road, Brill. Tenants.	To graze 20 cattle over Span Green, with Pikkle Lane and Nashways Lane, being the part of the land comprised in this register unit lying west of the lines lettered respectively A-B-C and D-E on the register map. ( Registration provisional )	The enclo Survey ma adjoining bearing t
3 1 JUL 1970	887 2nd. Jan., 1970	Dennis Stanley Pointer, 2, Park Rise, Ambrosden, Oxon. Tenant.	see entry No. 20 To graze IO cattle and 50 sheepover Span Green, with Pikkle Lane and Nashways Lane, being the part of the land comprised in this register unit lying west of the lines lettered respectively A-B-C and D-E on the register map. (Registration provisional)	The enclo sheets nu as shown this regi
-17	888 2nd Jan	Leonard William Bruce Hawes,	see entry No. 20 To graze 2 ponies, 25 sheep and 12 cattle over Span Green with Pikkle Lane and Nashways Lane	The enclo

C.R. Form 3

### Registration authority

Register unit No. CL. 109 Edition No. I

See Overlcaf for Notes

#### the land (if any) to which ached

ure numbered I29 on the Ordnance Survey Map bers XXVI S.E. or XXVII W. adjoining the shown on the supplemental map bearing the this registration.

ure numbered 137 on the Ordnance Survey map, bers XXVI S.E. or XXVII W. adjoining the lanes on the supplemental map bearing the number of tration.

ures numbered 121, 120, 96 and 119 on theurvey map, sheets numbers XXVI S.E. or XXVII W. the lanes, as shown on the supplemental map e number of this registration.

sures numbered 136 and 129 on the Ordnane p, sheets numbers XXVI S.E. or XXVII W. the lanes, as shown on the supplemental map he number of this registration.

sure numbered 137 on the Ordnance Survey map, mbers XXVI S.E. or XXVII W. adjoining the lanes on the supplemental map bearing the number of stration.

sure number 122 on this Ordnance Survey I mhome VVIIT O. E. adioining th VIII

No. and date of note		No. and date of note	
of note	Notes	oj note	Notes
		-	
	*		
322. · ·			а.
		· ·	
		· · · · ·	
			Sec. 19
		na an a	
	*		
and the second se		1	



C.R. Form 3 Note: This section contains the registration of every right of common registered under the Act as exercisable over the whole or any part of the land described in the land section of this register unit.

## Register of COMMON LAND

### RIGHTS SECTION-Sheet No. 4

				-	
	1	2	3	4	5
	No. and date of entry	No. and date of application	Name and address of every applicant for registration, and the capacity in which he applied	Particulars of the right of common, and of the land over which it is exercisable	Particulars of th the right is attac
25	18 JUL 1970	885 2nd Jan., I9 <b>70</b>	Mrs. Margaret Daisy Evans, I6, Little London Green, Oakley, Aylesbury. Tenant.	To graze one pony, 20 cattle and 40 sheep over Span Green, with Pikkle Lane and Nashways Lane being the part of the land comprised in this register unit lying west of the lines lettered respectively A-B-C and D-E on the register map. ( Registration-provisional )	The enclos shown on t registrati
31	19 JUL 1970	885 2nd Jan., 1970	Mrs. Margaret Daisy Evans, I6, Little London Green, Oakley, Aylesbury. Owner.	To graze I pony, 20 cattle and 40 sheep over Span Green, with Pikkle Lane and Nashways Lane being the part of the land comprised in this register unit lying west of the lines lettered respectively A-B-C and D-E on the register map. ( Registration-provisional )	The part o enclosures Survey Map the number
	20 1 1 NOV 197	5	to rights previously regist	e registrations at entries nos. 14, 15, 16 an ered at entries nos. 9, 10, 11, 12 and 13 abo lation 9 (5) of The Commons Registration (Gen	ve, were de
	21 1 4 DEC 1971		The registrations at entries Nos	1 to 13 inclusive and 18 and 19 above, which were di	sputed, becam

### Registration authority

BUCKINGHAMSHIRE COUNTY COUNCIL

Register unit No. CL. 109 Edition No. I

See Overleaf for Notes

### the land (if any) to which ached


osure numbered II8 on the Ordnance Survey map as the supplemental map bearing the number of this tion.

of Little London Green Farm comprising the es numbered 102, 84 and 85 on the Ordnance up as shown on the supplemental map bearing or of this registration.

e, which relate deleted as being ulations, 1966.

ame final on 28th August, 1978.

No. and date of note	Notes				No. and date of note	Notes	
	-		a R				
					i si		
				X		je Normali se	
		r.					, ,



COMMONS REGISTRATION ACT 1965

COMMON LAND.

NOTE: This section contains the registration of every person registered under the Act as owner of any of the land described in the land section of this register unit. It does not contain any registration in respect of land of which the freehold is registered under the Land Registration Acts 1925 and 1936, but the absence from this section of a registration in respect of any land described in the land section does not necessarily indicate that the freehold of that land is registered under those Acts.

### OWNERSHIP SECTION—Sheet No. 1

**Register of** 

1	2	3	4
No. and date of entry	No. and date of application	Name and Address of person registered as owner	Particulars of the land to which the registr
1	210	Brill Parish Council	The whole of the land
1st Augus	3rd May,	(Name and address of Clerk: Thomas Arthur Butler, The Square, Brill).	shown coloured red (see no
1968	1968.	(Registration provisional).	
2	1		hereme finel on let Aum
-1 SEP 1972		The registration at entry no. 1 above, being undisputed	, became illiar on ist Augu
	2 		
· · ·			
1 .			
	×		

C.R. Form 4

#### Registration authority

BUCKINGHAMSHIRE COUNTY COUNCIL

Register unit No. CL.109 Edition No. 1

See Overleaf for Notes

ation applies

in this register unit, except the land

ist, 1972.

No. and date of note	Notes	No. and date of note	Notes		
1.	The Registration at entry no. 1 overleaf has been amended under	2			
	Section 12 of the Act, part of the land(shown coloured red on the				
23 SEP 1989	Register Map) having been registered under the Land Registration				
	Acts 1925 - 1971.				
-					
	8 · · · · · · · · · · · · · · · · · · ·				
-					
1					
1990 - 1990 - 1990 - 1990 - 1990 - 1990 - 1990 - 1990 - 1990 - 1990 - 1990 - 1990 - 1990 - 1990 - 1990 - 1990 -					
-					
		1			

-#\$\$43<sup>00</sup>8 3 **3** .

